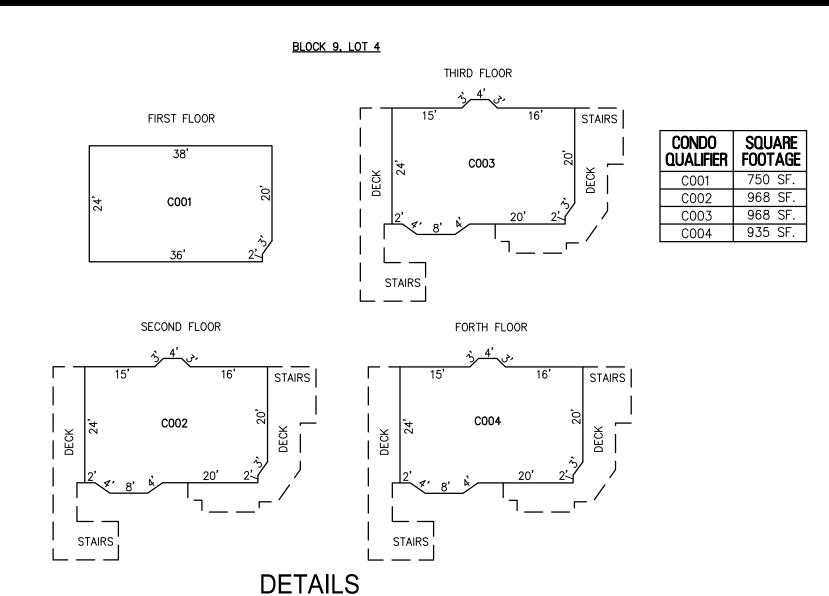


UARE	CONDO QUALIFIER	SQL F001
7 SF.	C1401	997
7 SF.	C1402	1510
0 SF.	C1403	1510
0 SF.	C1404	997
7 SF.	C1405	1510
D SF.	C1406	1510
) SF.	C1501	997
SF.	C1502	1510
SF.	C1503	1510
SF.	C1504	997
SF.	C1505	1510
SF.	C1505	1510
SF.	C1500	997
SF.	C1601	1510
SF.	C1602	1510
SF.		997
SF.	C1604	
SF. SF.	C1605	1510
	C1606	1510
SF.	C1701	997
SF. SF.	C1702	1510
	C1703	1510
- -	C1704	997
	C1705	1510
	C1706	1510
. .	C1801	997
. .	C1802	1510
	C1803	1510
-	C1804	997
F.	C1805	1510
F.	C1806	1510
F.	C1901	997
F.	C1902	1510
	C1902 C1903	1510
<u>.</u>	C1903 C1904	997
$\frac{1}{2}$	C1904 C1905	1510
· ·		1510
• F.	C1906	
÷	C2002	2200
= =	C2003	1510
 	C2004	997
 	C2005	1510
·. ·.	C2006	1810
<u>. </u>		
<u>-</u>		
SF.		
iF.		
SF.		
SF.		
F.		
SF.		

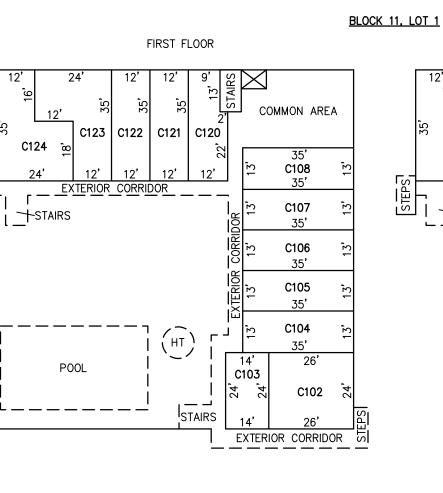
SEE SHEET 2

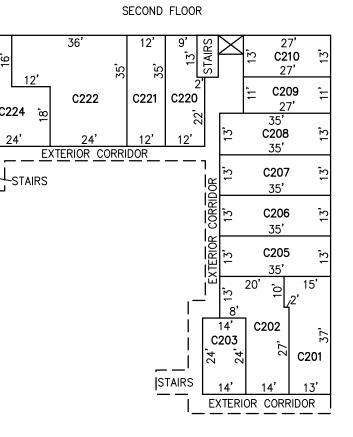
2.01



BLOCK 9, LOT 4 FRANKFORT HOUSE CONDOMINIUM **104 S FRANKFORT AVENUE**

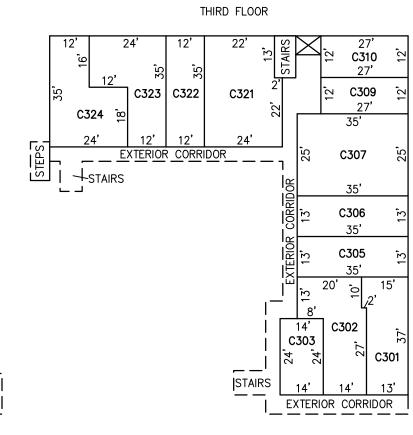
SCALE: 1"=20'

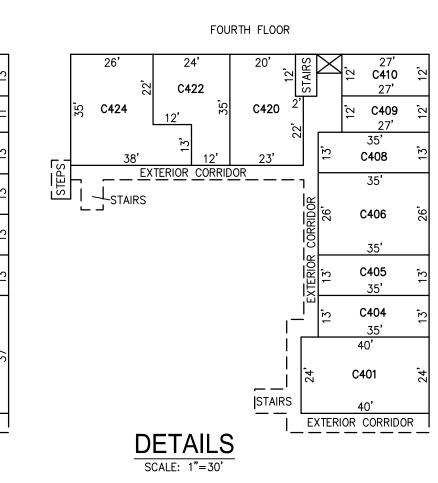


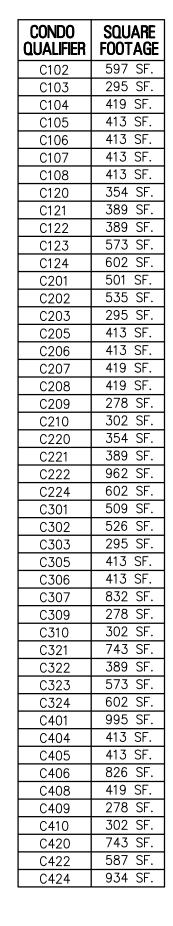


BLOCK 11, LOT 1 5300 BOARDWALK CONDOMINIUM

"THIS TAX MAP SHEET HAS BEEN DIGITALLY **REVISED USING COMPUTER-AIDED** DRAFTING/DESIGN (CADD) & COORDINATE GEOMETRY (COGO). IT IS BASED ON THE ORIGINAL DIGITALLY DRAWN TAX MAP PLATE BEARING THE OFFICIAL NEW JERSEY DIVISION TAXATION APPROVAL STAMP WITH APPROVAL DATE JULY, 20, 2016. SERIAL NUMBER 1070 AND SIGNATURE OF JUDY P. MILLER, CTA, CHIEF PROPERTY ADMINISTRATION AND SHELLY REILLY, CTA, PRINCIPAL FIELD REPRESENTATIVE. THE ORIGINAL DIGITALLY DRAWN TAX MAP PLATE WITH THE OFFICIAL APPROVAL STAMP IS ON FILE WITH REMINGTON & VERNICK ENGINEERS."









ATLANTIC COUNTY NEW JERSEY SCALE: NOTED DATE: 2-19-2015

CHARLES E. ADAMSON NJ PROFESSIONAL LAND SURVEYOR LIC. NO. 42627 REMINGTON, VERNICK & WALBERG ENGINEERS 845 N. MAIN STREET, PLEASANTVILLE, NJ. 08232 (609) 645-710, FAX (609) 645-7076

WEB SITE ADDRESS WWW.RVE.COM TO SHOW CONDITIONS AS OF 3-01-2022

2.01